KALISPELL BYPASS (US 93 ALTERNATE)

Airport Road (2 Lanes) elevated over KBP for 1/3 mile

TO JEANETTE RANKIN SCHOOL

- > Bridge spans over 4 lanes of KBP
- Rebuild 1/3 mile of 2-lane KBP
- Roundabout at north ramps
- Roundabout at south ramps
- Rebuild 600 ft. of Cemetery Road

		Description	Screening Criteria											
	Ш	Comparison Criteria:	Traffic			Safety			Geotech	Bridge	Environmental	Right-of-Way	Constructability	Maintena
	Ŧ	KALISPELL BYPASS	Capacity on KBP	Travel Time on KBP	Capacity at Interchange Intersections	Vehicle Conflicts on KBP	Vehicle Conflicts on Side Streets	Discourage Wrong-Way Entry	Soft Ground	Bridge Size (length & # lanes)	Environmental Impacts	Minimal Acquisition Area	Detours, Public Travel Disruption, etc.	Long-Te Maintenance
Airport Road Interchange														
	1	Diamond Interchange w/ 2 Roundabouts				0			0	\bullet	0			•

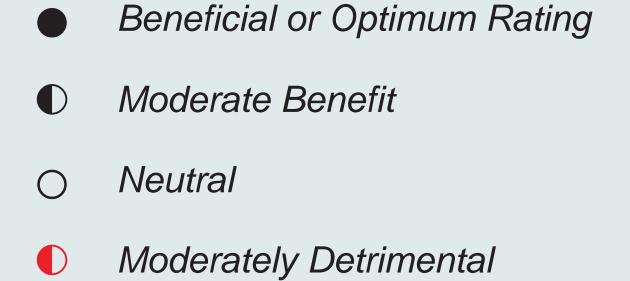








AIRPORT ROAD 1: Diamond Interchange with Two Roundabouts



Detrimental or Lowest Rating

KALISPELL BYPASS (US 93 ALTERNATE)

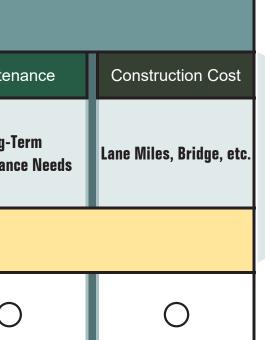
Airport Road (2 Lanes) elevated over KBP for 1/3 mile

TO JEANIETTE RANKIN SCHOOL

- > Bridge spans over 4+ lanes of KBP
- > Rebuild 1/3 mile of 2-lane KBP
- Signal at north ramps
- Stop sign at south ramps
- > Rebuild & widen 700 ft. of Cemetery Road

	Description	Screening Criteria											
	Comparison Criteria:	Traffic			Safety			Geotech	Bridge	Environmental	Right-of-Way	Constructability	Maintena
#		Capacity on KBP	Travel Time on KBP	Capacity at Interchange Intersections	Vehicle Conflicts on KBP	Vehicle Conflicts on Side Streets	Discourage Wrong-Way Entry	Soft Ground	Bridge Size (length & # lanes)	Environmental Impacts	Minimal Acquisition Area	Detours, Public Travel Disruption, etc.	Long-Te Maintenance
Airport Road Interchange													
2	SE Loop Ramp w/ 5-leg Signal					0	•	0		0			0

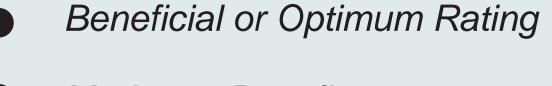








AIRPORT ROAD 2: SE Loop Ramp with 5-leg Signal



- Moderate Benefit
- O Neutral
- Moderately Detrimental
 - Detrimental or Lowest Rating

KALISPELL BYPASS (US 93 ALTERNATE)

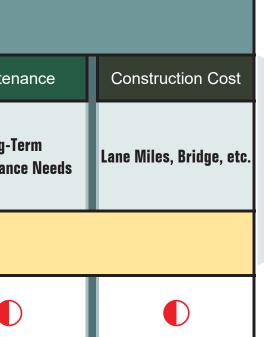
> Airport Road (2 Lanes) elevated over KBP for 1/3 mile

TO JEANETTE RANKIN SCHOOL

- > Bridge spans over 4+ lanes of KBP
- Rebuild 1/3 mile of 2-lane KBP
- Roundabout at north ramps
- Stop sign at south ramps
- Rebuild 600 ft. of Cemetery Road

		Description	Screening Criteria											
		Comparison Criteria:	Traffic			Safety			Geotech	Bridge	Environmental	Right-of-Way	Constructability	Maintena
	#		Capacity on KBP	Travel Time on KBP	Capacity at Interchange Intersections	Vehicle Conflicts on KBP	Vehicle Conflicts on Side Streets	Discourage Wrong-Way Entry	Soft Ground	Bridge Size (length & # lanes)	Environmental Impacts	Minimal Acquisition Area	Detours, Public Travel Disruption, etc.	Long-Te Maintenance
		Airport Road Interchange												
	3	SE Loop Ramp w/ 5-leg Roundabout						0	0		0			

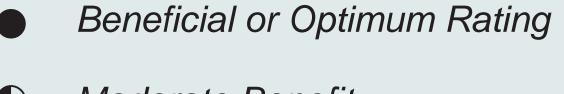








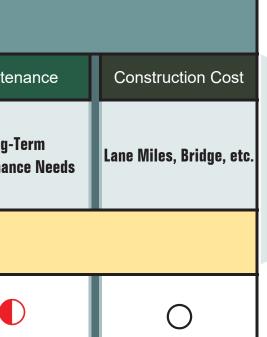
AIRPORT ROAD 3: SE Loop Ramp with 5-leg Roundabout



- Moderate Benefit
- O Neutral
- Moderately Detrimental
 - Detrimental or Lowest Rating



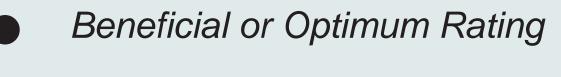
		Description	Screening Criteria											
	11	Comparison Criteria:	Traffic			Safety			Geotech	Bridge	Environmental	Right-of-Way	Constructability	Maintena
7	F	KALISPELL BYPASS	Capacity on KBP	Travel Time on KBP	Capacity at Interchange Intersections	Vehicle Conflicts on KBP	Vehicle Conflicts on Side Streets	Discourage Wrong-Way Entry	Soft Ground	Bridge Size (length & # lanes)	Environmental Impacts	Minimal Acquisition Area	Detours, Public Travel Disruption, etc.	Long-Te Maintenanc
	Airport Road Interchange													
		SW Loop Ramp w/ 2 Signals					0		0					







AIRPORT ROAD 4: SW Loop Ramp with Signals



- Moderate Benefit
- O Neutral
- Moderately Detrimental
 - Detrimental or Lowest Rating