
SUPERIOR




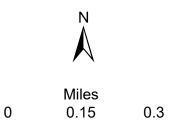


Route Numbers



Boundaries





PREPARED BY THE STATE OF MONTANA DEPARTMENT OF TRANSPORTATION GEOSPATIAL INFORMATION SECTION Created August 2021 in ArcGIS Pro 2.6.1. Esri,Inc. NAD 1983 StatePlane Montana FIPS 2500 Lambert Conformal Conic



